
Transportation News









Transportation Improvement Program

The TIP is a three-year transportation plan that outlines the projects that will be started in the next three years. Due to the limited amount of local, state and federal funding available each year for transportation improvements, it is important to prioritize the projects and in some cases, space out the phases of a project over several years. The phases a project goes through include preliminary engineering, right-of-way engineering and acquisition, and construction. What year the phase of a project is undertaken is determined based on the availability of funding and the price of the phase of the project. The priority of projects is assessed each year when UTAB updates the TIP after an evaluation of each project's progress and the available funds.

The Fiscal Year 2007-09 TIP covers local highway and transit projects included for fiscal years 2007, 2008, and 2009, and state highway (INDOT) projects through 2008. Because INDOT is making changes to their TIP process, the state project list was not updated for 2009. Beginning with Fiscal Year 2008, the TIP will change from a three year plan to a four year plan. This new requirement will comply with the new transportation bill called SAFETEA-LU which MPOs (Metropolitan Planning Organizations) are required to follow. The following pages list projects included in the current TIP for fiscal years 2007, 2008, and 2009.

TIP Status Report

The following list contains federally / locally funded projects:

2006 Status Report			
Local Road Projects	Phase	Local Road Projects	Phase
Aboite Center Rd: W. Jefferson Blvd	to RW	Landin Rd @ North River Rd	CN
Coventry LN		Intersection Improvement	In Progress
Added Travel Lanes	Resubmitted	Maplecrest Rd: Lake Ave to SR 930	RW
Ardmore Ave: Lwr Hunington Rd to	CN	New Construction	Resubmitted
Airport Expressway		Moeller Rd: Green Rd to Hartzell Rd	PE
New Construction	In Progress	Road Reconstruction	Resubmitted
Auburn Rd @ Cook Rd & Clinton St	PE/RW	Rose Ave: Landin Rd to Green St	RW/CN
Intersection Improvement	Resubmitted	Road Reconstruction	In Progress
Bass Rd: Hillegas Rd to Scott Rd	PE	St Joe Ctr Rd: St Joe Rd to Reed Rd	CN
Road Reconstruction	Resubmitted	Added Travel Lanes	Resubmitted
Carroll Rd: Corbin Rd to .5 mi w/o Co	rbin Rd PE	St Joe Ctr Rd: Reed Rd to Maplecrest	Rd PE
Reconstruction/Realignment	Resubmitted	Reconstruction/Realignment	Resubmitted
Dupont Rd: Pine Mills Rd to Auburn	Rd CN	State Blvd: Spy Run Ave to Clinton S	t PE
Reconstruction/Realignment	In Progress	Added Travel Lanes	Resubmitted
Flutter Rd: Schwartz Rd to Maplecres	st Rd PE	Spring St Bridge over NS RR	PE
Reconstruction/Realignment	Resubmitted	Bridge Reconstruction	Resubmitted
Gump Rd: SR 3 to Coldwater Rd	PE	Wayne Trace: Pontiac St to Oxford St	RW
Road Reconstruction	Resubmitted	Reconstruction/Realignment	Resubmitted

Abbreviations

CN=Construction PE=Preliminary Engineering RW=Right-of-way

Northeastern Indiana Regional Coordinating Council

Norman Yoder

Chairperson,
City of Auburn
DeKalb County

J. Phillip Burt

Vice Chairperson, Allen County

Connie R. Miles

Dekalb County

Gene Donaghy

Governor's Appointee

Graham Richard

City of Fort Wayne Allen County

Janet Ordway

DeKalb County

Kevin Woodward

Wells County

Roy Buskirk

Allen County

Ted Ellis

City of Bluffton Wells County

Terry McDonald

Allen County

William Hartman

Allen County

In This Issue

Local TIP Projects......pg 2, 3,4
State TIP Projects......pg 4,5
Local TIP Map......pg 6
Transit News......pg 6
State TIP Map......pg 7
Gas Can Exchange....pg 7

Urban Transportation Advisory Board

Dave Ross

Chairperson FW City Engineer

Mayor Terry McDonald

Vice Chairperson, New Haven Representative

Bob Kennedy

Board of Public Works

Dave Gionet

Fort Wayne Public Transportation Corp. (Citilink)

Linda Bloom

Allen County Commissioner

Pam Holocher

Fort Wayne Representative

Robert Alderman

INDOT

Rov Buskirk

Allen County Council

Susan Hoot

Allen County Planning Commision Representative

Tom Smith

Fort Wayne Planning Commission

Tory Richardson

Fort Wayne/Allen County Airport Authority

William Hartman

Allen County Highway Director

Dave Holtz Jerry Halperin

INDOT (Non-voting member)

Larry Heil

Federal Highway Administration (Non-voitng members)

Transportation News

Summer 2006



Transportation Improvement Program

The following list contains <u>federally/locally</u> funded projects:

Miss the 2006 Status Report?

Flip back to the front page!

For Project Locations see map on page 6

2007 Projects		2007 Projects	
Local Projects	Phase	Local Projects	Phase
Aboite Center Rd: W. Jefferson Blvd to Coventry Ln	RW	Marketing/Education for Ozone Awareness	CN
AddedTravelLanes		(Gas Can Exchange Program)	
Aruburn Rd @ Cook Rd & Clinton St	PE/RW	Maplecrest Rd: Parrett Rd to SR 930	CN
Intersection Improvements		New Construction	
Bass Rd: Hillegas Rd to Hadley Rd	PE	Maysville/Stellhorn Rd: Koester D. to Maplecrest Rd	PE
Road Reconstruction		Added Travel Lanes	
Carroll Rd: Corbin Rd to .5 mi W/o Corbin Rd	PE	Moeller Rd: Green St to Hartzell Rd	PE
Road Reconstruction/Realignment		Road Reconstruction	
Coverdale Rd: Indianapolis Rd to Airport Exp PE	E/RW/CN	Spring St Bridge over NS Railroad	PE/RW
Road Reconstruction		Bridge Reconstruction	
Dartmouth Dr @ Washington Cntr Rd	CN	St Joe Ctr Rd: St Joe Rd to Reed Rd	CN
Intersection Improvement		Added Travel Lanes	
Getz Rd/W. Jefferson Blvd/Covington Rd	CN	St Joe Ctr Rd: Reed Rd to Maplecrest Rd	PE
Intersection Improvements		Road Reconstruction/Realignment	
Flutter Rd: Schwartz Rd to Maplecrest Rd	PE	State Blvd: Spy Run Ave to Cass St	PE
Road Reconstruction/Realignment		Added Travel Lanes	
Gump Rd: SR 3 to Coldwater Rd	PE	Towpath Trail: Rockhill Park to Ardmore/Taylor Int.	CN
Road Reconstruction		New Trail	
IPFW Pedestrian Bridge over St Joseph River	CN	Wayne Trace: Pontiac St to Oxford Ave	RW
New Construction		Added Travel Lanes	
Maplecrest Rd: Lake Ave to SR 930	RW		
New Construction			

Fort Wayne Public Transportation Corporation Hybrid Option for Four Buses Other Maintenance Equipment AVL Communications Capital and Subscription CMAQ-TransitAwareness Bus Shelters, Street Furniture, and Signage CMAQ-FareFreeOzoneAlertDays Northside Satellite Terminal CMAQ-Additional Peak Hour Service (1/2 Hr Peak Service) Six Buses Standard (low floor) 35' CMAQ-Biodiesel Alternative Fuel Cost Differential Four Buses Standard (low floor) 40' JARC-JobAccess Revers Commute Downtown Streetscape/Bus Stop Improvements Capitalization of Maintenance Costs Hybrid Option for Six Buses Complementary Paratransit Costs



Abbreviations

CN=Construction PE=Preliminary Engineering RW=Right-of-way

Did You Know.....

In 2005 the daily Vehicle Miles of Travel (VMT) for the Metropolitan Planning Area (MPA) was over 7.3 million miles traveled.

That number is up nearly 200,000 thousand from 2004.

Transportation Improvement Program

The following list contains <u>federally / locally</u> funded projects:

CONSTRUCTION ZONE

For Project Locations see map on page 6

2008 Projects		2008 Projects BEGI	VS
Local Projects	Phase		
Aboite Center Rd: W. Jefferson Blvd to Coventry Ln	CN	Maplecrest Rd: Lake Ave to State Blvd	PE
Added Travel Lanes		Road Reconstruction	
Aruburn Rd @ Cook Rd & Clinton St	CN	Moeller Rd: Green St to Hartzell Rd	RW
Intersection Improvement		Road Reconstruction	
Carroll Rd: Corbin Rd to .5 mi W/o Corbin Rd	RW	St Joe Center Rd: Reed Rd to Maplecrest Rd	RW
Road Reconstruction/Realignment		Road Reconstruction	
Flutter Rd: Schwartz Rd to Maplecrest Rd	RW	State Blvd: Spy Run Aveto Cass St	RW
Road Reconstruction/Realignment		Added Travel Lanes	
Gump Rd: SR3 to Coldwater Rd	RW	Wayne Trace: Pontiac St to Oxford St	CN
Road Reconstruction		Bridge Reconstruction	
Fort Way	<u>yne Public Tra</u>	nsportation Corporation	
Five Minibuses (body on chassis)		CMAQ-Additional Peak Hour Service (1/2 Hr Peak Service)	
AVL/Communication Subscription Cost		CMAQ-Biodiesel Alternative Fuel Cost Differential	
Other Maintenance Equipment		Capitalization of Maintenance Costs	
CMAQ-TransitAwareness		Complementary Paratransit Costs	
CMAQ-Fare Free Ozone Alert Days			

2009 Projects		2009 Projects		
Local Projects	Phase	Local Projects	Phase	
Bass Rd: Hillegas Rd to Hadley Rd	RW	Spring St Bridge over NS Railroad	CN	
RoadReconstruction		Bridge Reconstruction		
Fort Wayne Public Transportation Corporation				
Fourteen Heavy Duty Buses		Hybrid Option for Fourteen Buses		
AVL/Communication Subscription Cost		Capitalization of Maintenance Costs		
Other Maintenance Equipment		Complementary Paratransit Costs		

Transportation Improvement Program

The following list contains <u>locally funded</u> projects:

For Project Locations see map on page 6

<u>2007-2009 Projects</u>		2007-2009 Projects	
Local Road Projects	Phase	Local Road Projects	Phase
ArdmoreAve@TaylorSt	CN	Lake Ave from Coliseum Blvd to Reed Rd	CN
Intersection Improvements		RoadReconstruction	
Ardmore Ave from Jefferson Blvd to Taylor St	CN	Lake Ave from Hobson Rd to Coliseum Blvd	CN
RoadReconstruction		RoadReconstruction	
Clinton St/Leo Rd/Mayhew Rd	CN	North Glendale Ave from Jefferson Blvd to North Bend Dr	CN
Intersection Improvements		New Construction	
Coldwater Rd from Union Chapel Rd to N/o Gump Rd	CN	Union Chapel Rd from Interstate 69 to Tonkel Rd	CN
RoadReconstruction		RoadReconstruction	
Lahmeyer@StJoeCtrRd	CN	Union Chapel Rd @ Leo Rd/SR 1	CN
Intersection Improvements		Intersection Improvements	



Abbreviations

Transportation Improvement Program Human Service Agencies FY 2007

The following list contains <u>federally/locally funded</u> modified passenger vans:

2006 Funding Cycle	
Human Service Agency	Description
Allen County Council on Aging	Low Floor Mini Van with Ramp (replacement)
Community Transportation Network	Medium Transit Vehicle with Lift (replacement)
Turnstone Center	Medium Transit Vehicle with Lift (replacement)

SLOWER TRAFFIC KEEP RIGHT

Transportation Improvement Program

The following list contains <u>federally</u>/<u>state funded</u> projects:

For Project Locations see map on page 7

Tot Project Escations see map on page 7				
2006 Projects		2006 Projects		
State Projects	Phase	State Projects	Phase	
I-69: bridge over Yohne Rd	PE	US 30: from US 33 to I-69	PE	
Bridge Rehabilitation		Added Travel Lanes		
SR 1: @Grabill/Hosler Rd	PE	US 33: over S branch of Benward Ditch, 2.85 mi N/o US 30	RW	
Intersection Improvements		Small Structure Replacement		
SR 1: @ Amstutz Rd (NB left-turn lane)	PE	US 33: from US 30 to Cook Rd (includes signs & signals)	CN	
Intersection Improvements		Added Travel Lanes		
SR 1: from I-69 to 0.21 mi E/o Tonkel Rd	PE	Coldwater Rd: Nand Sof I-69 Interchange	CN	
Added Travel Lanes (includes signals & signs)		Pavement Patch and Rehabilitation		
SR 3: from Ludwig Rd to Dupont Rd (includes signals)	RW	Airport Exp: At-Grade Railroad Crossing (ID#478051H)	CN	
Added Travel Lanes (includes signals)		Railroad Protection Upgrade		
SR 3: @ Carroll Rd	CN	EdsallAve	PE/CN	
Pipe Lining		Railroad Protection Upgrade		
SR3: @ Cedar Canyons Rd	CN	EversonRd	PE/CN	
New Signal Installation		Railroad Protection Upgrade		
SR 14: @ Allen County/Whitley County Line Rd	PE	HighSt	PE/CN	
Intersection Improvements		Railroad Protection Upgrade	12011	
SR 14: Scott Rd to Hadley Rd	RW	North River Rd: At-Grade Railroad Crossing (ID#478208L)	CN	
Added Travel Lanes (includes signals & signs)	1011	Railroad Protection Upgrade	CIV	
SR 37: over Bottem Ditch & Grice Ditch, N/o I-469	RW	McArthur Dr. At-Grade Railroad Crossing (ID#478052P)	CN	
Small Structure Replacement	1011	Railroad Protection Upgrade	CIV	
SR 101: bridge over Maumee River	PE	MorganRd	PE/CN	
Bridge Rehabilitation	1 L	Railroad Protection Upgrade	THEI	
SR 930: @ Washington Blvd and Coliseum Blvd	PE	Noyer Rd: At-Grade Railroad Crossing (ID#478039B)	CN	
Interchange Modification	1 L	Railroad Protection Upgrade	CIV	
SR 930: @ Wayne Haven St	CN	Probst Rd	PE/CN	
New Signal Installation	CIV		TL/CN	
JS 24: from .5 mi E/o I-469 to .5 mi E/o Ryan/Bruick Rd	PE	RyanRd RyanRd	PE/CN	
· · · · · · · · · · · · · · · · · · ·	FE		PE/CN	
New Road Construction (includes interchange) JS 24: from .5 mi E/o Ryan/Bruick Rd to .5 mi E/o Webster Rd	PE	Railroad Protection Upgrade	PE/CN	
•	PE	RouseyRd	PE/CN	
New Road Construction (includes interchange)	DE	Railroad Protection Upgrade	DE/CM	
JS 24: from .5 mi W/o SR 101 to Indiana/Ohio State Line	PE	SampsonRd	PE/CN	
New Road Construction (includes interchange)	DE	Railroad Protection Upgrade	O. P. O. I.	
JS 27: on NB Spy Run Ave from St Mary's River to Riverside Ave	e PE	South County Line Rd: At-Grade Railroad Crossing (ID#47810	9N) CN	
Road Rehabilitation		Railroad Protection Upgrade	DE C	
JS 30: @ US 33	PE	StateSt	PE/CN	
Interchange Modification		Railroad Protection Upgrade		
US 30: from Flaugh Rd to US 33	PE	Winters Rd: At-Grade Railroad Crossing (ID#478114K)	CN	
Added Travel Lanes		Railroad Protection Upgrade		

Abbreviations



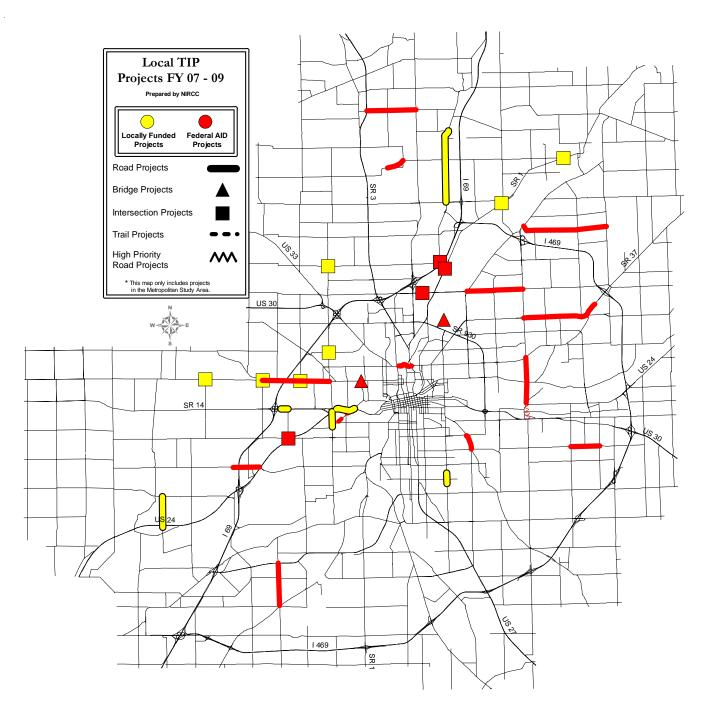
Transportation Improvement Program

The following list contains <u>federally / state funded projects</u>:

For Project Locations see map on page 7

2007 Projects		2007 Projects	
State Projects	Phase	State Projects	Phase
I-69: Meyer Ditch @ Allen/Dekalb County Line	PE	US 24: from .5 mi E/o Webster Rd to .5 mi W/o SR 101	PE
Small Structure Replacement		New Road Construction	
I-69: from 0.83 mi N/o SR 1 to 9.51 mi N/o SR 1	PE	US 24: from .5 mi E/o Ryan/Bruick Rd to .5 mi E/o Webster Rd	RW
Pavement Rehabilitation (Includes 7 bridges)		New Road Construction (includes interchange)	
SR 1: @Grabill/HoslerRd	RW	US 24: from .5 mi E/o I-469 to .5 mi E/o Ryan/Bruick Rd	RW
Intersection Improvements		New Road Construction (includes interchange)	
SR 1: from I-69 to 0.21 mi E/o Tonkel Rd	RW	US 24: from .5 mi W/o SR 101 to Indiana/Ohio State Line	RW
Added Travel Lanes (includes signals & signs)		New Road Construction (includes interchange)	
SR 14: @ Allen County/Whitley County Line Rd	RW	US 27: on NB Spy Run Ave from St Mary's River to Riverside Ave	e RW
Intersection Improvements		RoadReconstruction	
SR 14: @ West Hamilton Rd	CN	US 27: bridge over St Mary's River	PE
Signal Installation		Bridge Replacement	
SR 37: over Bottern Ditch & Grice Ditch, N/o I-469	CN	US 27: realign SB US 27 from Spy Run Creek to E4th St	PE
Small Structure Replacement		RoadReconstruction	
SR 101: bridge over Brown Ditch	PE	US 30: @ US 33	RW
Bridge Replacement		Interchange Modification	
		IPFW Pedestrian Bridge over St Joseph River	CN
		New Construction	

2008 Projects		2008 Projects	
	Phase	State Projects	Phase
I-69: bridge over Dennis Ditch 1.7 mi N/o Lafayette Ctr Rd	PE	US 30: from US 33 to I-69	RW
Small Structure Replacement		Added Travel Lanes	
I-69: from 0.48 mi S/o Coldwater Rd to 0.86 mi N/o SR 1/Dupont	CN	Pedestrian Bridge over St Joseph River (IPFW)	CN
Rd (includes 2 bridges, signs and lights)		New Construction	
AddedTravelLanes		SR 101: bridge over Brown Ditch 3.59 mi S/o US 30	RW
I-469: from 0.7 mi W/o SR 1 to 0.5 mi E/o US 27	PE	Bridge Replacement	
(includes 10 bridges)		SR 101: bridge over Maumee River	CN
Pavement Replacement		Bridge Rehabilitation	
I-469: from 0.5 mi E/o US 27 to 0.32 mi S/o Tillman Rd	PE	SR 930: @ Washington Blvd and Coliseum Blvd	RW
(includes 3 bridges)		Interchange Modification	
Pavement Replacement		US 27: over Valentine Ditch 3.2 mi N/o Adams/Allen Co Line	PE
SR 1: @ Amstutz Rd (NB left-turn lane)	RW	Small Structure Replacement	
Intersection Improvements		US 27: bridge over St Mary's River	RW
SR 1: from I-69 to 0.21 mi E/o Tonkel Rd	CN	Bridge Replacement	
Added Travel Lanes (includes signals & signs)		US 27: bridge over Spy Run Creek	PE
SR 3: Willow Creek Access Rd over Willow Creek 6.17 mi N/o I-69	PE	Small Structure Replacement	
Small Structure Replacement		US 30: bridge over Spy Run Creek 6.7 mi E/o Whitley/Allen Co L	ine PE
SR 3: bridge over Willow Creek 6.17 mi N/o I-69	PE	Small Structure Replacement	
Small Structure Replacement		US 30: bridge over Solon Ditch 0.27 mi E/o Whitley/Allen Co Lir	ne PE
SR 3: Huntertown Drain-Equalizer 7.07 mi N/o I-69	PE	Small Structure Replacement	
Small Structure Replacement		US 30: bridge over Seeger Ditch 4.9 mi E/o Whitley/Allen Co Lin	e PE
SR 14: from Scott Rd to Hadley Rd	CN	Small Structure Replacement	
Added Travel Lanes (includes signals & signs)		US 30: bridge#3 over Seeger Ditch 5.25 mi E/o Whitley/Allen Co I	LinePE
SR 37: @ Antwerp Rd/Water St	CN	Small Structure Replacement	
Intersection Improvement		US 30: Solon Rd Branch 2.3 mi E/o Whitley/Allen Co Line	PE
US 30: from Flaugh Rd to US 33	RW	Small Structure Replacement	
Added Travel Lanes			

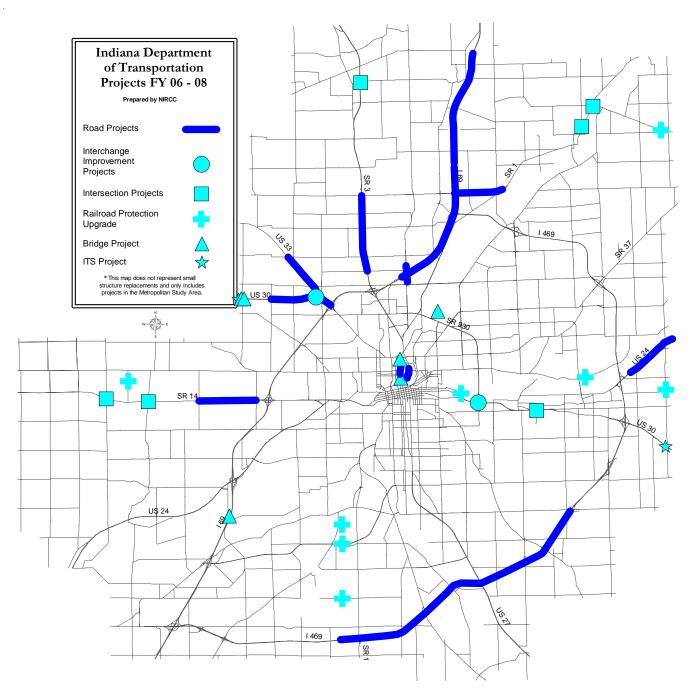


* Projects located outside the metropolitan planning area are not displayed on this map.

Transit News

Stops and Routes on the Web

During the summer of 2005, NIRCC staff began a study to identify the location of each bus stop on the Citilink (Fort Wayne's Public Transit Corporation) bus system. Using a handheld GPS device, staff traveled to each bus stop location on the system to gather coordinates and relative information about the stop. The bus stops along with Citilink's bus routes will be available on the Web soon. Once we have finished error testing Allen County's iMap will add the bus stops and bus routes to there GIS website (www.acimap.us). This will give you the ability to overlay the routes and stops on top of aerials and streets. Not only can you see where bus stops and routes are located, but you can also use the info tool on the map to find out the name, frequency, and contact information for each route and stop.



* Projects located outside the metropolitan planning area are not displayed on this map.

Gas Can Exchange Program

In 2004 Allen County was designated as a "non-attainment area" because the measurable pollutants exceeded the acceptable standards. In an effort to reduce the pollutants the Allen County Ozone Task Force in cooperation with Home Depot sponsored a free gas can exchange program on June 3, 2006 at the Lake Avenue location. The purpose of the exchange program was to remove traditional vented gas cans for more modern and environmentally friendly gas cans. The newer gas cans are self venting and spill proof. These two features reduce the amount of harmful pollutants released into the air.

By 2009 the U.S. EPA expects to have a federal rule in place that mandates only efficient, environmentally (Continued on Pg. 8)

NIRCC

630 City-County Building One East Main Street Fort Wayne, Indiana 46802-1804

Telephone: (260) 449-7309 Fax: (260) 449-7682

Gas Can Exchange continued...

conscious portable fuel containers be bought and sold throughout the United States. It is estimated that Americans spill 9 million gallons of gasoline per year, largely in attempts to fill small engines in lawn mowers, chain saws, generators and outboard motors. The spilled gasoline emits ozone-forming pollutants into the air as the gasoline evaporates and also contributes to contamination of watersheds.

Resources estimate that the exchange of 1,000 conventional gas cans for low-emitting gas cans equates to the reduction of over 3.60 tons of VOC (Volatile Organic Compounds) emissions per year. That is equivalent to removing 85 automobiles from the highway. It is estimated that traditional cans account for about 87 tons a day of ozone-forming pollution. That is equal to emissions from about 1 million automobiles.

By replacing inefficient and dated portable fuel containers, harmful gasoline fumes will be reduced by up to 75%. By using environmentally friendly portable fuel containers, Allen County will reduce ozone-forming pollution, take a significant step toward becoming an "attainment area," and would be a healthier place for its residents to live.

The exchange on June 3 was a success! 918 of the 1000 environmentally friendly gas cans were given out. A number of people even used the event to discard more than one old gas can. The next gas can exchange program is being planned for the spring of 2007.





Sponsored by the Allen County Ozone Task Force and



